300 DARK HOLLOW RD
301 RIVER RD
302 MILLSTONE RD
304 GREGG HILL RD
306 HOFF HILL RD
510 OVERBECK LOOP RD
518 COVEL HILL RD
519 COFFEEPOT LOOP RD
520 BORLAND LOOP RD
585 MCKINNEY LA
586 CHURCH LA

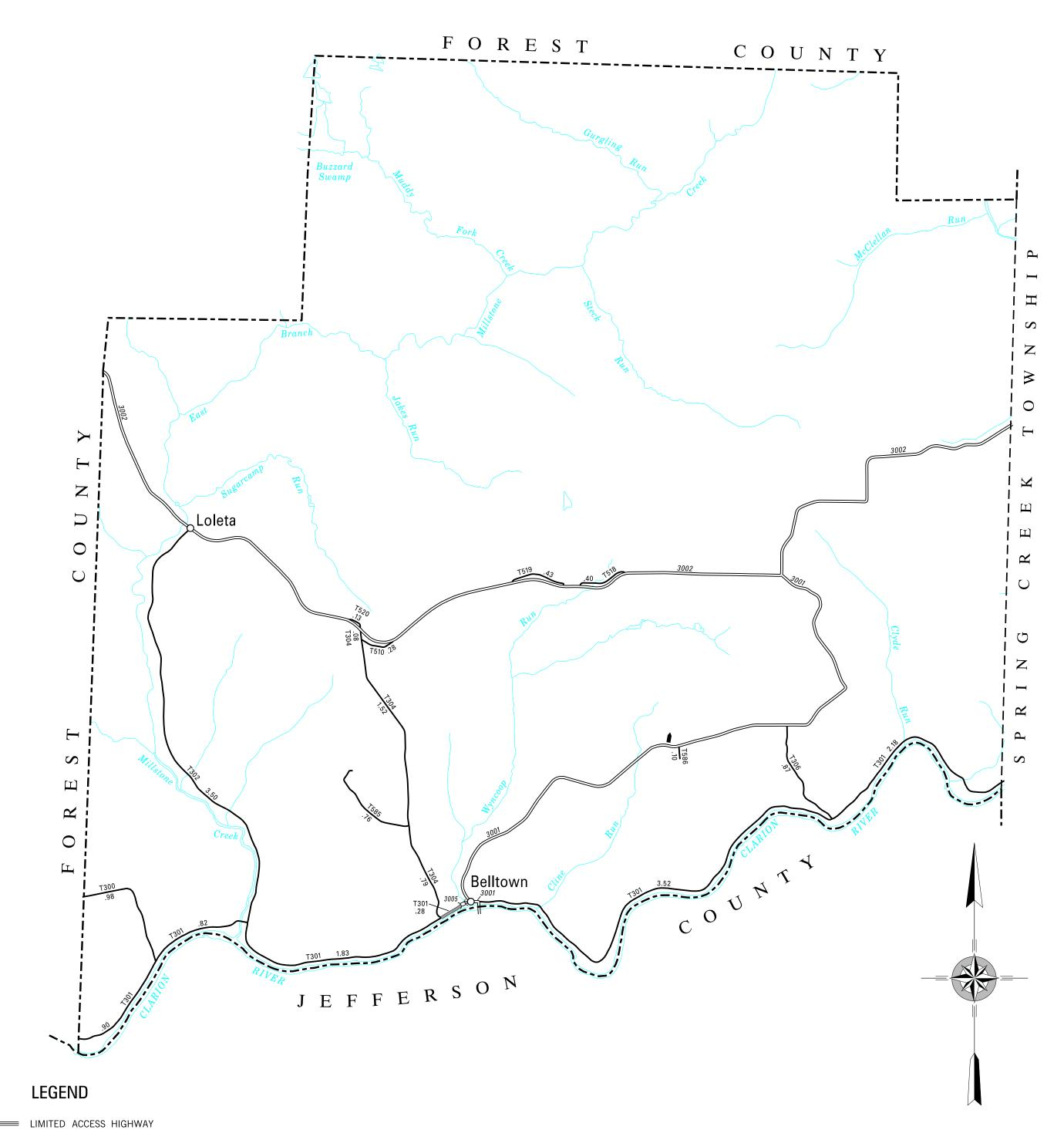
TOTAL MILES

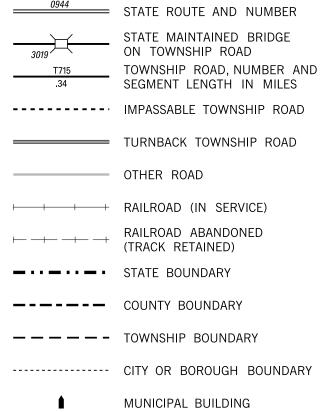
Township Road System 19.37*

State Highway System 14.05

Total ____33.42

* Includes ACT 32 Turnback Mileage of .28





COPIES OF THIS MAP ARE AVAILABLE AT NOMINAL COST CONTACT:

PENNSYLVANIA DEPARTMENT OF TRANSPORTATION SALES STORE P.O. BOX 3451

HARRISBURG, PENNSYLVANIA 17105–3451
TELEPHONE: (717)787–6746

MILLSTONE SECOND CLASS TOWNSHIP MAP

ELK COUNTY

PREPARED BY THE
PENNSYLVANIA DEPARTMENT OF TRANSPORTATION

BUREAU OF PLANNING AND RESEARCH GEOGRAPHIC INFORMATION DIVISION

IN COOPERATION WITH THE

U.S. DEPARTMENT OF TRANSPORTATION

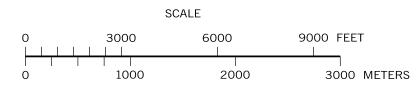
FEDERAL HIGHWAY ADMINISTRATION

MUNICIPAL CODE 24 208

MUNICIPAL CODE 24 208

THIS MAP IS PUBLISHED AS A SUPPLEMENTAL DOCUMENTATION OF LIQUID FUELS TAX FUND MILEAGES

REVISED PER FORM 990 DATED 9-3-97



TYPE 5 MAP MILLSTONE TOWNSHIP ELK COUNTY PENNSYLVANIA

MUNICIPALITIES

SPLIT MILEAGE BETWEEN